TAYLOR MILL CITY OFFICIALS

MAYOR

DANIEL L. BELL

CITY ADMINISTRATIVE OFFICER

BRIAN HANEY

CITY COMISSIONERS

CAROLINE BRADEN MARK KREIMBORG ROSE MERRITT DANIEL E. MURRAY

PUBLIC WORKS DIRECTOR

MARC RODEN

GENERAL NOTES

- 1. ALL DONSTRUCTION STALL CONFORM 10 THESE PLANS AND SPECIFICATIONS AND THE RENTLICK DEPARTMENT OF HIGHWAYS STANDARD SPECIFICATIONS FOR ROAD AND BRIDGE CONSTRUCTION.
- 2: ALL DISTURBED AREAS ARE TO BE RESTORED (SEEDED AND MULCHED) BY THE CONTRACTOR AND SHALL PROCEED WITH JOB PROBRESSION. THE CONTRACTOR SHALL ALSO BE RESPONSIBLE FOR REMOVING ANY DECESS MATERIALS AT THE SITE AND MAINTAINING ALL SEEDED AND MULCHED AREAS UNTIL PROJECT COMPLETION AND FINAL INSPECTION PER KOOT SPEC. 212. A RESIDENTIAL YARD SHALL BE RESTORED WITHIN SEVEN (7) DAYS AFTER CONSTRUCTION. (INCIDENTAL TO PROJECT)
- 3. ALL APPLICABLE RECOMMENDATIONS IN KENTLICKY'S BEST MANAGE MENT PRACTICES MANUAL SHALL BL FOLLOWED BY THE CONTRACTOR. INCLUDING SEEDING OF DISTUBBED GROUND.
- 4. THE CONTRACTOR SHALL LIMIT THEIR WORK AREA TO THE EASEMENTS AND RIGHTS-OF-WAY SHOW ON THESE PLANS UNLESS WITTEN PERMISSION IS GIVEN BY THE PROPERTY OWNER AND APPROVED BY THE CITY OF LAYLOR MILL.
- 5. ALL OSHA, STATE AND LOCAL SAFETY REGULATIONS SHALL BE FOLLOWED DURING CONSTRUCTION.
- B. THIS PLAN SHOWS THE APPROXIMATE LOCATION OF UNDERGROUND UTILITIES (GAS, WATER, STORM SEWER, SANITARY SEWER, TELEPHONE, ELECTRIC, ETC.), THE PREPARER DOPS NOT GUARANTET FIRIN ACCURACY: OR CORRECTIVES: THE WORMATION PROVIDED SHALL BE FIELD WERFIELD PRIOR TO CONSTRUCTION, THE CONTRACTOR SHALL BE RESPONSIBLE FOR MAINTAINING THE UTILITY AS WELL AS THE SERVICE LATERALS AT ALL TIMES DURING CONSTRUCTION, THE CONTRACTOR SHALL PRACTICE CARE DURING THE GRADING AND TRENCH EXCAVATION AND SHALL BE RESPONSIBLE FOR REPLACING ANY SERVICES THAT ARE DAWINGD DURING CONSTRUCTION AT THERE REPLANSE.

7. FOHTY-EIGHT (48) HOURS BEFORE EXCAVATION IS TO COMMENCE, THE CONTRACTOR SHALL NOTIFY THE FOLLOWING AGENCIES: THE KENTUCKY UTILITY PROTECTION SERVICE AND ALL OTHER UTILITIES THAT MAY HAVE UNDERGROUND UTILITIES INVOLVING THIS PROLECT AND ARE NON-WIENIERS OF KENTUCKY UNDERGOUND PROTECTION.

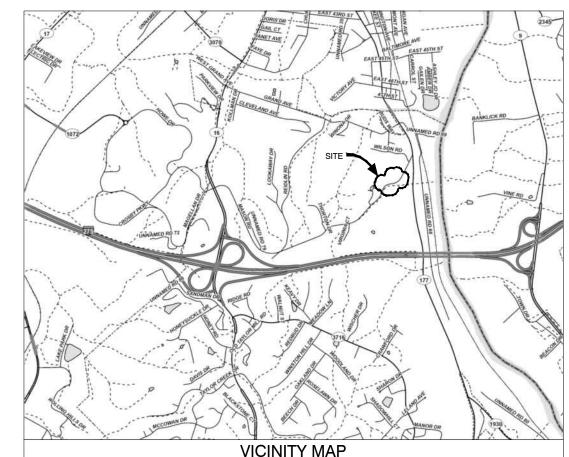
8. NO CONSTRUCTION SHALL COMMENCE UNTIL ALL KENTON COUNTY AND THE CITY OF IAYLOH MILL PERMITS HAVE BEEN ISSUED AS REQUIHED.

TRAFFIC CONTROL NOTES

- 1. THE CONTRACTOR SHALL BE ALLOWED TO CLOSE MASON ROAD WITHIN THE PROJECT LIMITS FOR A DURATION NOT TO EXCEED SEVEN (7) CALENDAR DAYS, CONTRACTOR SHALL RESPONSIBLE FOR ROAD CLOSVITE AND DETOUR SIGNAGE.
- 2. THE CONTRACTOR SHALL BE ALLOWED TO CLOSE MASON ROAD WITHIN THE PROJECT LIMITS DURING WORK HOURS.
- 3. THE CONTRACTOR SHALL ALLOW FOR LOCAL TRAFFIC TO ACCESS DRIVEWAYS WITHIN THE PROJECT LINUTS.
- 4. WORK HOURS SHALL BE LIMITED TO THE HOURS OF &:00 A.M. TO &:00 P.M., MONDAY THROUGH SATURDAY.
- 5. ALL MAINTENANCE OF TRAFFIC PROCEDURES SHALL MEET THE REQUIREMENTS OF THE MANUAL OF UNFORM TRAFFIC CONTROL DEVICES AND SECTION 112 OF KTC STANDARD SPECIFICATIONS, THE CONTRACTOR SHALL PROVIDE SUFFICIENT SIGN. WARNING UGHTS, RARRICADES, DETOUR SIGNS, OR OTHER NECESSARY DEVICES TO MAKE THE SITE SAFE TO THE TRAVELING PUBLIC, COST FOR THESE ITEMS SHALL BE INCLUDED IN TEM 112-WAINTENANCE OF TRAFFIC.
- 5. II SHALL BE THE CONTHACTOR'S HESPONSIBILITY TO SUBMIT TO THE ENGINEER AND THE OWNER A TRAFFIC CONTROL PLAN FOR THIS PROJECT.
- 7. PRIOR TO ANY CONSTRUCTION, THE CONTRACTOR SHALL NOTIFY THE CITY OF TAYLOR MIL POLICE DEPARTMENT AND FIRE DEPARTMENT. AT ALL TIMES, EMERGENCY VEHICLES SHALL BE GIVEN ACCESS.

CITY OF TAYLOR MILL KENTON COUNTY, KENTUCKY MASON ROAD STABILIZATION

190985





K.Y.T.C. SPECIFICATIONS

THE LATEST STANDARD SPECIFICATIONS OF THE KENTUCKY TRANSPORTATION CABINET, INCLUDING CHANGES AND SUPPLEMENTAL SPECIFICATIONS THERETO SHALL GOVERN THIS IMPROVEMENT.

SOURCE OF BOUNDARY INFORMATION

THE BOUNDARY INFORMATION SHOWN ON THESE PLANS IS BASED UPON PLANNING AND DEVELOPMENT SERVICES OF KENTON COUNTY G.I.S. MAPPING AND DOES NOT REPRESENT AN ACTUAL FIELD BOUNDARY SURVEY BY CT CONSULTANTS, INC.

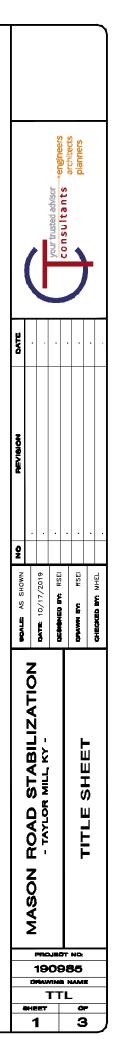
INDEX OF SHEETS

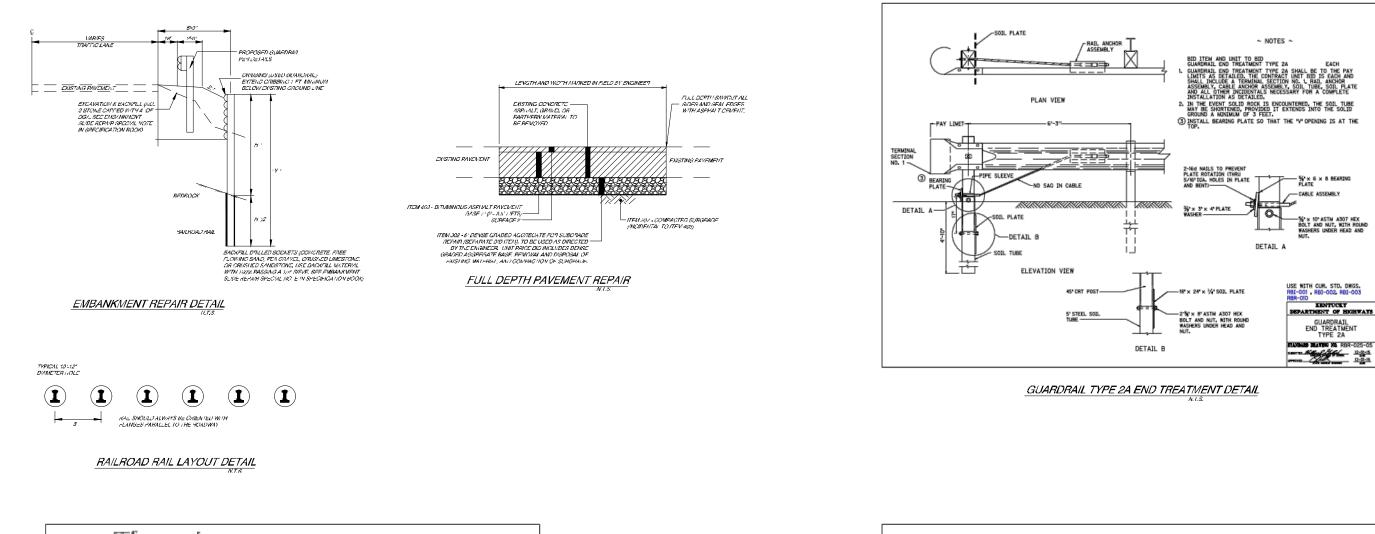
_E SHEET	1
TAIL SHEET	2
SON ROAD PLAN SHEET	3

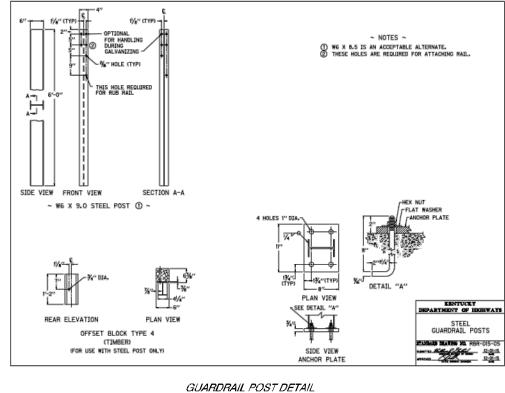


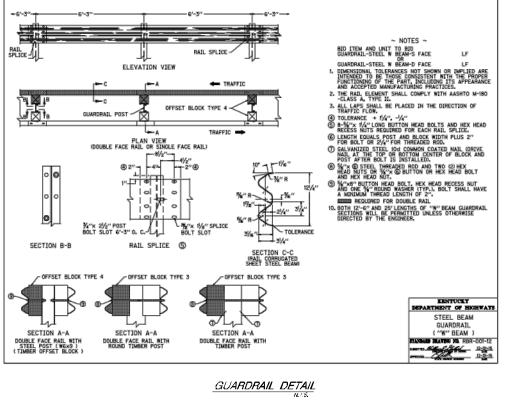
0 0	
SAN	EX. SANITARY SEWER
WAT	EX. WATER

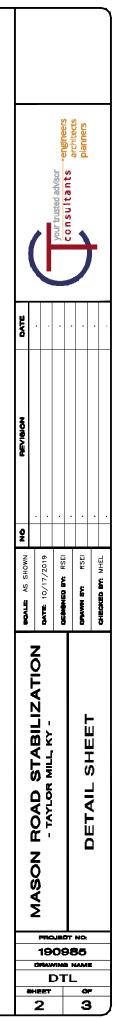
EX. PROPERTY LINE

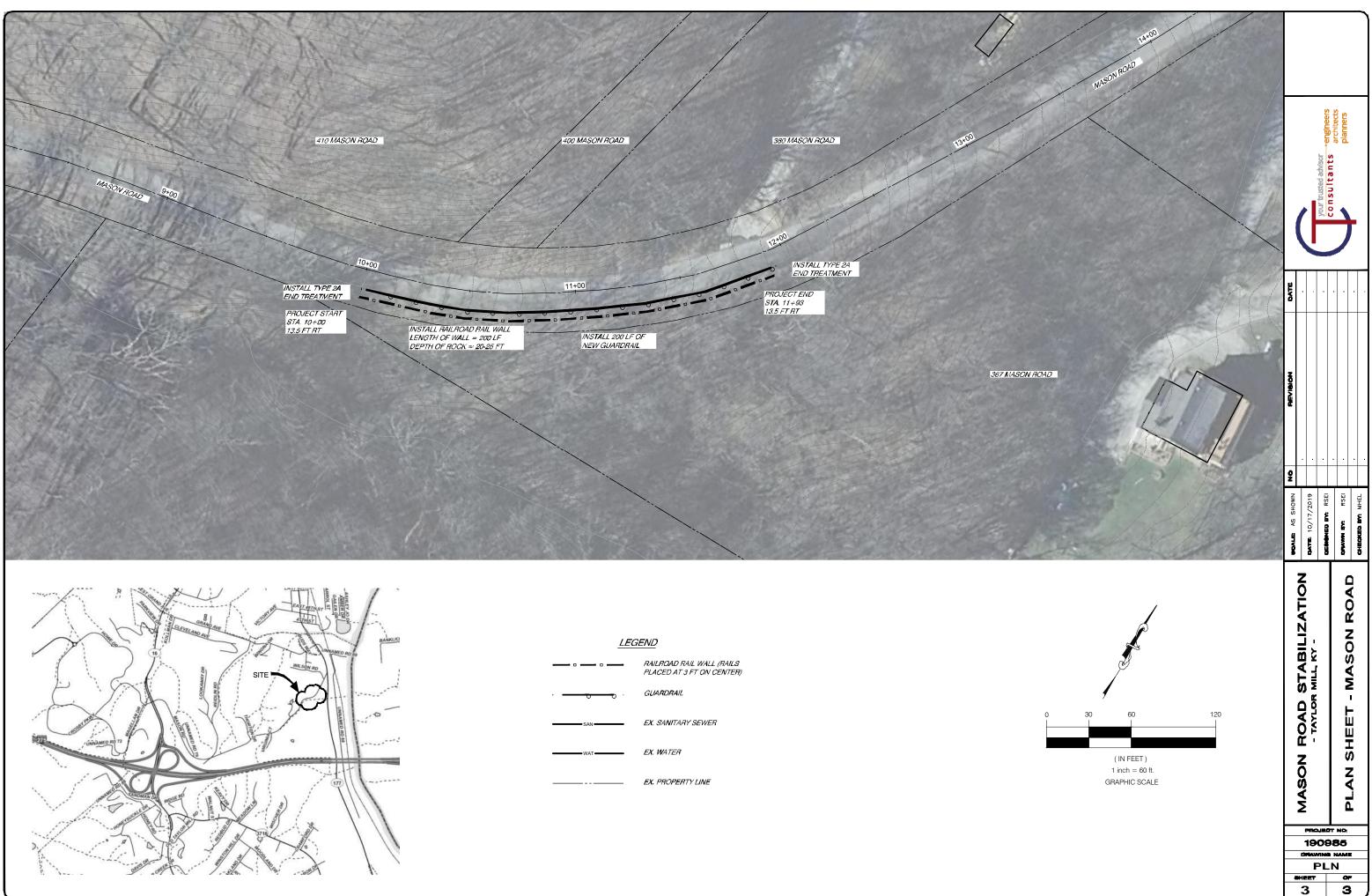


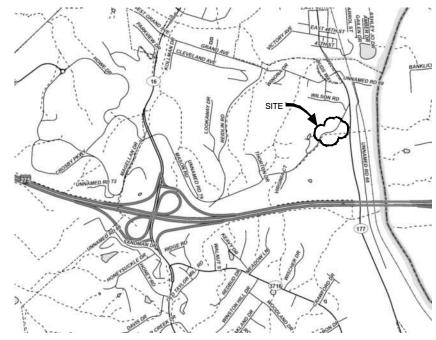












LEGEND		
0	RAILROAD RAIL WALL (RAILS PLACED AT 3 FT ON CENTER)	
· ·	GUARDRAIL	
SAN	EX. SANITARY SEWER	
WAT	EX. WATER	
	EX. PRÔPERTY LINE	